### Photo Location Map

- 29 Viewpoint Location
- Existing Substation
- Study Area



_	Segment 1
_	Segment 2A
_	Segment 2B










Date: 01/31/2024 Time: 2:44 pm Viewing Direction: Southwest





Photo simulations are for discussion purposes only. Final design is subject to change pending public, engineering, and regulatory review.

Viewpoint 30 30 Viewpoint Location - Segment 2A





Date: 01/31/2024 Time: 2:55 pm Viewing Direction: Southwest

Segment 2B





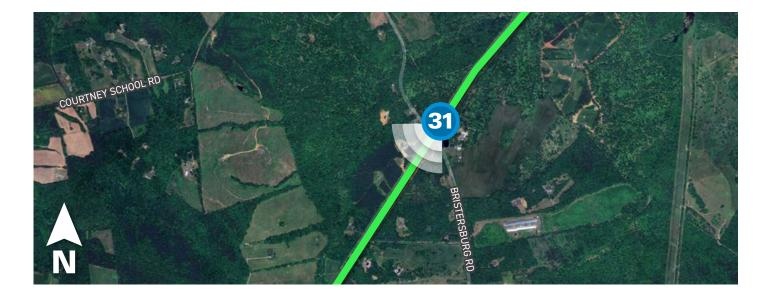
Photo simulations are for discussion purposes only. Final design is subject to change pending public, engineering, and regulatory review.


Viewpoint 31 Date: 02/01/2024 Time: 10:14 am Viewing Direction: Southwest 31 Viewpoint Location 🛛 💻 Segment 1





**PROPOSED CONDITIONS** 








## **MORRISVILLE TO WISHING STAR**

Transmission Line Project







Date: 02/01/2024 Time: 10:25 am Viewing Direction: Northwest





Photo simulations are for discussion purposes only. Final design is subject to change pending public, engineering, and regulatory review.

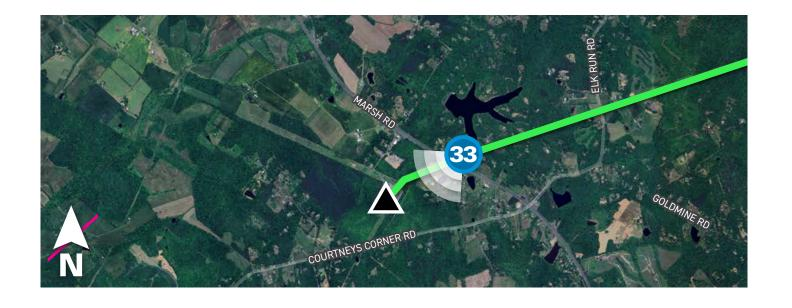
Viewpoint 33

33 Viewpoint Location 🛛 💻 Segment 1 🛛 🔺 Morrisville Substation



Date: 02/01/2024 Time: 1:20 pm Viewing Direction: Southwest

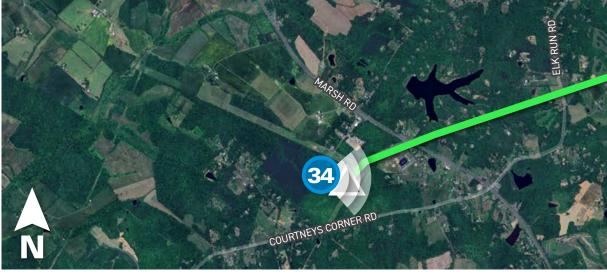














# **MORRISVILLE TO WISHING STAR**

Transmission Line Project







