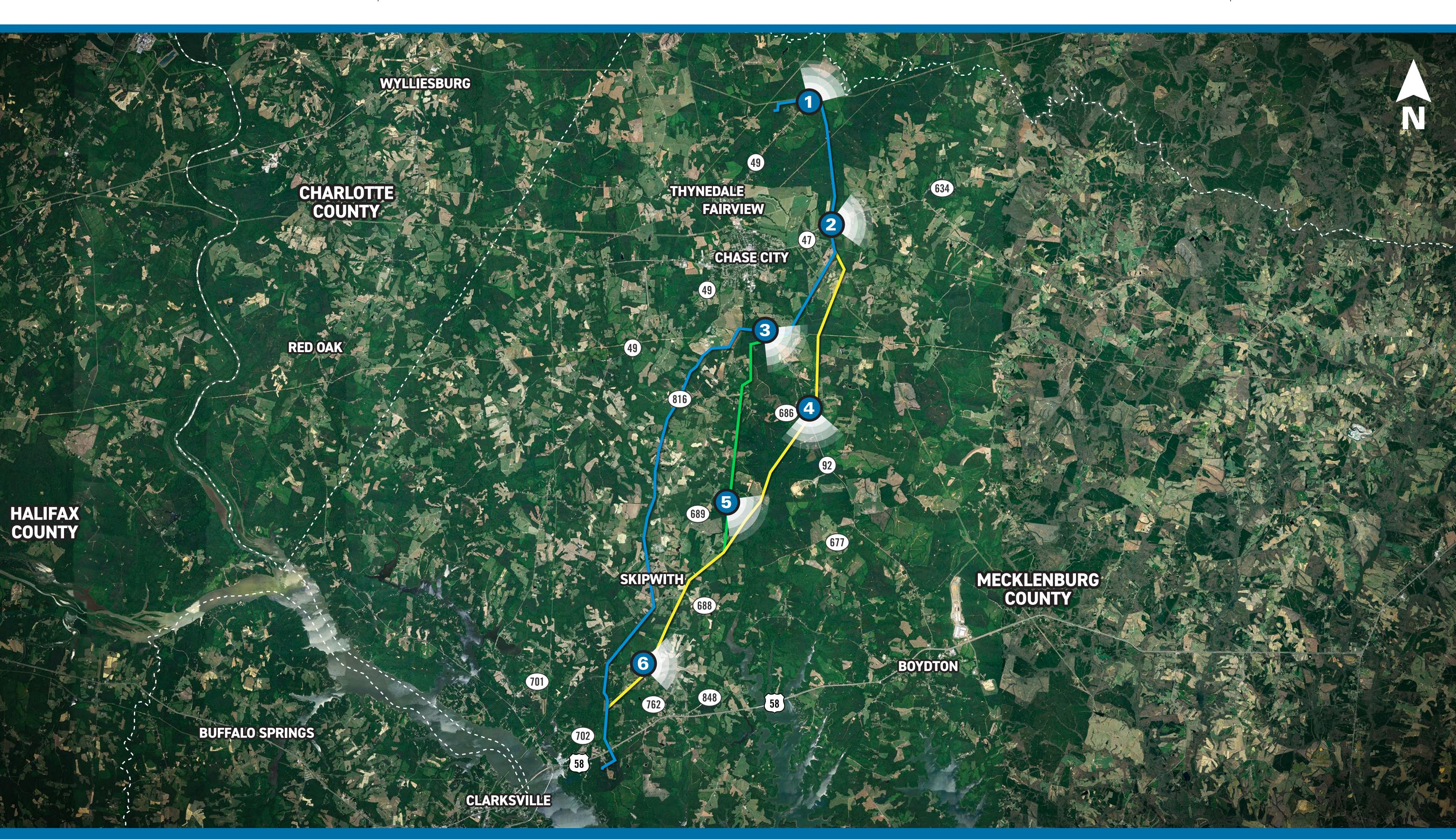
Transmission Line Project

Photo Location Map

1) Viewpoint Location — Route Alternative 3 — Route Alternative 4 — Route Alternative 5





Transmission Line Project

PROPOSED CONDITIONS

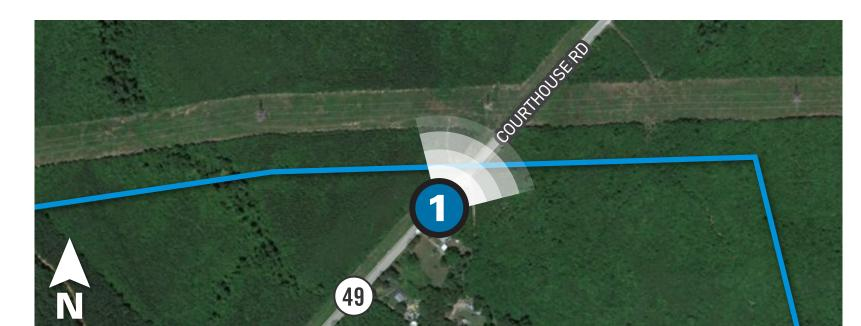
Viewpoint 1

Date: 04/28/2022 Time: 2:23 pm Viewing Direction: Northeast

Viewpoint Location
Route Alternative 3
Route Alternative 4


Route Alternative 5

Note: At this location all three routes share the same alignment.





Simulations are for discussion purposes only. Final design is subject to change pending public, engineering, and regulatory review.



Transmission Line Project


Viewpoint 2

Date: 04/28/2022 Time: 1:32 pm Viewing Direction: East


Viewpoint Location — Route Alternative 3 — Route Alternative 4

Route Alternative 5

Note: At this location all three routes share the same alignment.







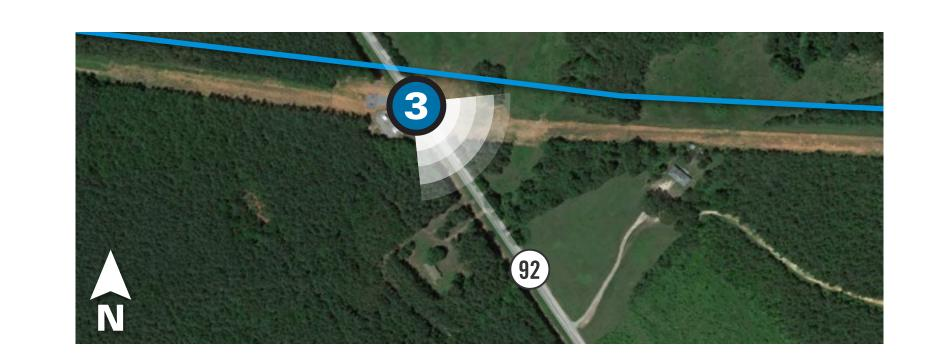


Transmission Line Project


Viewpoint 3

Date: 09/23/2022 Time: 9:56 am Viewing Direction: Southeast

Viewpoint LocationRoute Alternative 5









Transmission Line Project


Viewpoint 3

Date: 09/23/2022 Time: 9:56 am Viewing Direction: Southeast

3 Viewpoint Location — Route Alternative 3









Transmission Line Project


Viewpoint 4

Date: 09/23/2022 Time: 10:17 am Viewing Direction: South











Transmission Line Project

Viewpoint 5

Date: 09/22/2022 Time: 3:09 pm Viewing Direction: Southeast









Transmission Line Project

Viewpoint 5

Date: 09/22/2022 Time: 3:09 pm Viewing Direction: Southeast

5 Viewpoint Location — Route Alternative 4









Transmission Line Project

Viewpoint 6

Date: 09/22/2022 Time: 1:08 pm Viewing Direction: East

6 Viewpoint Location — Route Alternative 3 — Route Alternative 4

Note: At this location two routes share the same alignment.





